Tartu in Figures 2008



Symbols

Tartu is the second largest city in Estonia Tartu first mentioned in written The length of the River Emajogi in Tartu is Highest point above sea level Area

1030 10 km

79 m 38.8 km²









Arms of Tartu

Logo of Tartu

Flag of Tartu

Tartu City Day -June 29

Weather in 2007

Air temperature

Average relative humidity

absolute minimum temperature - February absolute maximum temperature - August Precipitation Number of rainy days Number of sunshine hours -27.6 °C +30.1 °C 695 mm 188 1,718 81%

Amount of

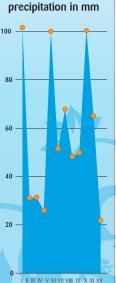
Average monthly air temperature °C



Number of sunshine hours







Population

| | 人 | |
|--|---|--|

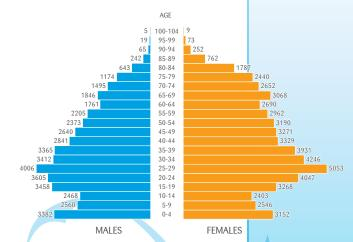
1.01.2005 100,872 1.01.2006 99,882 1.01.2007 98,214 1.01.2008 98,696 Density per sq km 2,544

Natural increase in 2007

Number of live births 1,462 Number of deaths 1,026 Natural increase 436

Population by age and sex 1.01.2008

Number of inhabitants in Population Registry



Ethnic composition 1.01.2008

Other nations 4%

Estonians 80%

Russians 16%

Entrepreneurship 1.01.2008

| Sole proprietors | 841 |
|-------------------------------|-------|
| Private limited company | 6,760 |
| Public limited company | 420 |
| Other commercial undertakings | 81 |
| Branches of foreign companies | 16 |
| Total | 8,118 |

Retail trade and catering 1.01.2008

| Number of stores of industrial goods | 970 |
|--|--------|
| Number of groceries and general stores | 134 |
| Number of chemist's shops | 50 |
| Number of catering establishments | 226 |
| number of seats | 14,211 |
| | |

Labour market in 2007

| Number of unemployed job-seekers | 2,679 |
|--|-------|
| Vacancies | 2,778 |
| Number of beginners-entrepreneurs getting starting support | 10 |



Land usage (ha) 1.01.2008

| | ha |
|--|---------|
| Land under residential buildings | 1,077.2 |
| Land under industrial enterprises | 282.5 |
| Other landed property (firms, social land) | 503.6 |
| Land under churches and graveyards | 49.2 |
| Railway | 70.1 |
| Streets, roads | 422.3 |
| Water bodies | 131.9 |
| Public parks, geen areas | 386.6 |
| Marshland and shrubs | 520.1 |
| Agricultural land | 38.2 |
| City's reserv land | 398.3 |
| Total | 3,880.0 |
| Land under taxation | 63% |

Construction of dwellinghouses in 2007

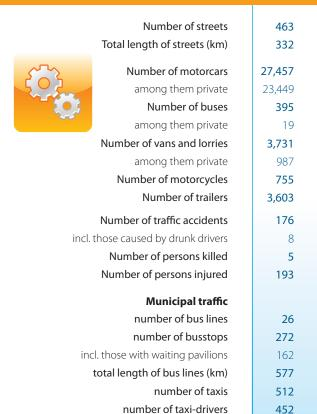
| New houses (including private buildings) | 73 |
|--|--------|
| number of dwellings | 493 |
| with useful floor space (m²) | 36,450 |

18,068 70% 49 1,822 11 1,217 132,512 97,220 42%

Tourism in 2007

| Vi | isitor | s of th | e Tar | tu In | form | natio | n Ce | ntre | |
|------|--------|---------|-------|--------|------|--------|--------|-------|----|
| | | | a | mon | g th | em fo | reig | ners | |
| Numb | er of | accon | nmod | latio | n es | tablis | shm | ents | |
| | | | | | nu | mbe | r of I | oeds | |
| | | | | 1 | Num | ber o | of h | otels | |
| | | | | | nu | mbe | r of I | beds | |
| | | | | | Ove | rnigl | nt st | ayes | |
| | Nig | hts sp | ent o | f fore | eign | visito | ors, | total | |
| | | | | Pe | rcen | tage | of F | inns | ξ. |

Communications in 2007



Length of piped water supply (km) 281 Length of the sewage disposal system (km) 314

Education 10.09.2007

| 34 | |
|---------|---|
| 6 | |
| 4,971 | |
| | |
| schools | students |
| 2 | 805 |
| 13 | 11,113 |
| 1 | 535 |
| 5 | 551 |
| 5 | 846 |
| 26 | 13,850 |
| | |
| | |
| 5 | 3,679 |
| 1 | 82 |
| | |
| 12 | 22,008 |
| 4 | 700 |
| | |
| | |
| | 4,971 |
| | 13,850 |
| | 3,679 |
| | 22,008 |
| 0 | 1,661 |
| | 866 |
| | 000 |
| | |
| | |
| 4 | 1 |
| | 6 4,971 schools 2 13 1 5 5 26 |

| Hobby o | lubs for young people | |
|---------|------------------------|---|
| | number of members | |
| | Youth organisations | |
| - | number of members | , |
| | Youth centres | |
| Mu | nicipal youth agencies | |

1,646 15 1,201

Culture in 2007



Number of theatre halls number of seats 1,490 number of attendances 138,000 Number of cinema halls 3 number of seats 578 number of attendances 226,600 Number of museums 17 number of visitors 264,000 Number of public libraries number of visits 588.000

Sports in 2008

Number of sports clubs 160 52 incl. those for young people club members 6.673 Number of 2 private physical training schools Number of gymnasiums 56 Number of stadiums 14 Number of swimming-pools 5 Number of ice-skating fields 6

Medical care in 2007

Tartu University Clinics 1 Institutions of family medicine 32 Private specialized medical institutions 25 Private dental care institutions 44 Tartu Ambulance Service 1 **Physicians** 919 including dentists 157 Nursing staff 1,365 Number of hospital beds 956 Average duration of treatment in days 6.3

Social aid in 2008

| Regional centres | 5 |
|---|-----|
| Child welfare establishments | 7 |
| Adult welfare establishments | 8 |
| The number of elderly and handicapped under home care | 294 |

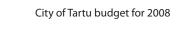
19,748

Social insurance 1.01.2008

| Number of persons receiving pension for full length of service required | 83 |
|---|--------|
| Number of persons receiving pension for incapacity for work | 5,170 |
| Number of persons receiving survivor's pension | 745 |
| Number of persons receiving national pension | 517 |
| Other | 95 |
| Total | 26,358 |
| | |

Number of old-age pensioners

City of Tartu budget for 2008

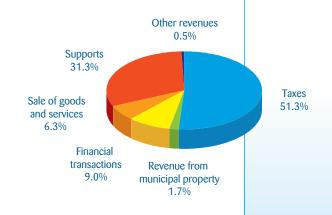


1.76 billion crowns

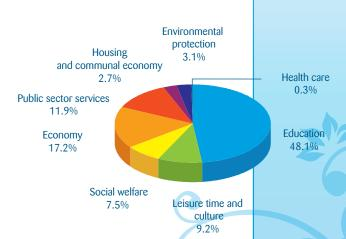
Tartu City Government in 2008

Members of City Government 6
Departments 11
Employees 311.5





Expenditures







Information Centre of Tartu

Phone +372 736 1101 e-mail: Lv@raad.tartu.ee www.tartu.ee Town Hall, 50089 Tartu, Estonia

Issued by the Information Service of the Tartu City Government Photos: Nelli Neevits Printed in April 2008



